

India Meteorological Department (Ministry of Earth Sciences)

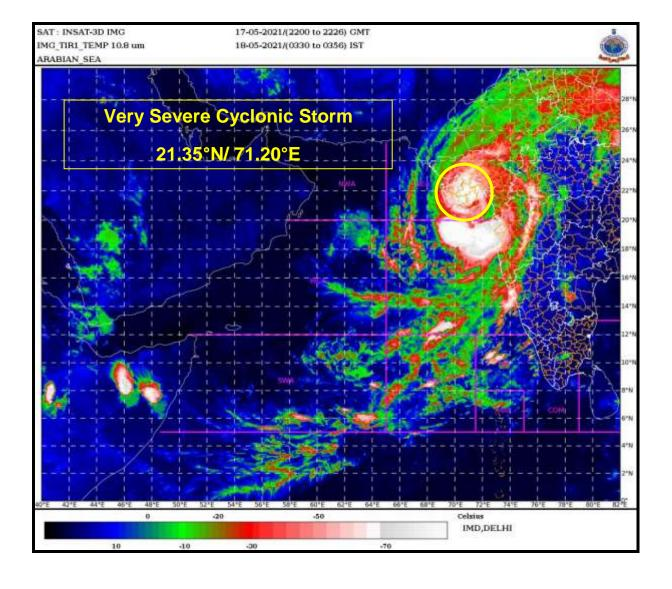
HOURLY UPDATE ON EXTREMELY SEVERE CYCLONIC STORM '**TAUKTAE**' OVER NORTHEAST ARABIAN SEA

BULLETIN NO. 18

DATE: 18-05-2021 TIME OF ISSUE: 0430 HRS IST

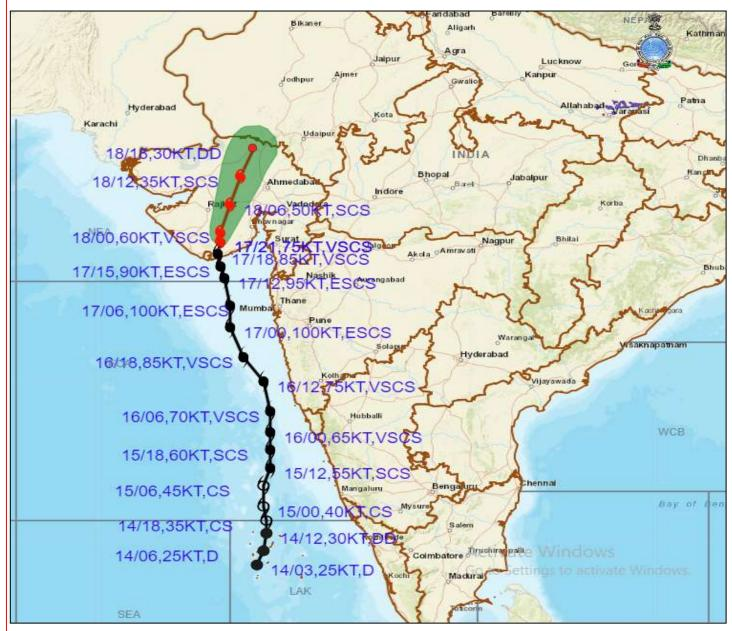
DATE/TIME (IST) OF	BASED ON 18-05-2021 (0330 HRS IST)
OBSERVATION	BAOLD ON 10 00 2021 (0000 1110 101)
LOCATION LATITUDE/LONGITUDE	THE VERY SEVERE CYCLONIC STORM 'TAUKTAE' LAY CENTRED AT 0330 HRS IST OF 18 TH MAY 2021 OVER SAURASHTRA, NEAR LAT. 21.35°N AND LONG. 71.20°E, ABOUT 80 KM NORTH-NORTHEAST OF DIU AND 25 KM SOUTH OF AMRELI. THE CYCLONE CONTINUES TO SHOW WEAKENING TREND.
	EYE IS DISORGANISING, WALL CLOUD IS WEAKENING.
CURRENT INTENSITY NEAR CENTRE	125-135 KMPH GUSTING TO 150 KMPH
PAST MOVEMENT	VERY SEVERE CYCLONIC STORM 'TAUKTAE' MOVED NORTH- NORTHEAST WARDS WITH A SPEED OF 13 KMPH DURING PAST 06 HOURS.
FORECAST MOVEMENT AND INTENSITY	IT WOULD MOVE NORTH-NORTEAST WARDS AND WEAKEN GRADUALLY INTO A SEVRE CYCLONIC STORM BY TODAY MORNING.
FORECAST RAINFALL	LIGHT TO MODERATE RAINFALL AT MOST PLACES WITH HEAVY TO VERY HEAVY FALLS AT A FEW PLACES AND EXTREMELY HEAVY FALLS AT ISOLATED PLACES VERY LIKELY OVER GUJARAT REGION AND HEAVY TO VERY HEAVY FALLS & EXTREMELY HEAVY FALLS AT ISOLATED PLACES VERY LIKELY OVER SAURASHTRA ON 18 TH MAY. ISOLATED HEAVY TO VERY HEAVY RAINFALL ALSO LIKELY OVER KUTCH DURING THE SAME PERIOD.
FORECAST WIND SPEED (KMPH)	GALE WINDS SPEED REACHING 125-135 KMPH GUSTING TO 150 KMPH LIKELY TO PREVAIL ALONG & OFF GUJARAT COAST AMRELI, BHAVNAGAR, BOTAD; 10-120 KMPH GUSTING TO 130 KMPH OVER DIU, GIR SOMNATH, JUNAGARH, SURENDRA NAGAR, RAJKOT, KHEDA, BHARUCH, ANAND, SOUTH AHMEDABAD; 60-70 KMPH GUSTING TO 80 KMPH LIKELY TO PREVAIL ALONG & OFF DADRA, NAGAR HAVELI, DAMAN,

	VALSAD, NAVSARI, SURAT, SURENDRA NAGAR DISTRICTS AND
	SQUALLY WIND SPEED REACHING 50-60 KMPH GUSTING TO 70
	KMPH OVER DEVBHOOMI DWARKA, JAMNAGAR, PORBANDAR,
	RAJKOT, MORBI, DISTRICTS OF GUJARAT TILL MORNING OF
	18 TH AND GRADUALLY DECREASE THEREAFTER.
FORECAST STORM	TIDAL WAVE ABOVE ASTRONOMICAL TIDE IS LIKELY TO
SURGE	INUNDATE COASTAL AREAS DURING NEXT 06 HOURS, AS PER
	DETAILS BELOW:
	ABOUT 2-3 METER (M) OVER ANAND & AMRELI, GIR SOMNATH,
	DIU, BHAVNAGAR, 1-2 M OVER BHARUCH, SOUTHERN PARTS
	OF AHMEDABAD, ABOUT 01 M OVER SURAT, NAVSARI,
	VALSAD, AND 0.5 M OVER THE REMAINING COASTAL
	DISTRICTS OF GUJARAT DURING NEXT 06 HOURS.
FORECAST FOR	ISOLATED HEAVY RAINFALL LIKELY OVER NORTH KONKAN
	DURING NEXT 06 HOURS.
COASTAL	GALE WIND SPEED REACHING 60-70 GUSTING TO 80 KMPH
MAHARASHTRA	ALONG & OFF EXTREME NORTH MAHARASHTRA COAST AND
	SPEED REACHING 50-60 GUSTING TO 70 KMPH ALONG & OFF
	REMAINING PARTS OF NORTH MAHARASHTRA COAST DURING
	NEXT 06 HOURS.
REALISED WEATHER	WIND REPORTED AT 0230 HOURS IST OF 18.05.2021:
	BHAVNAGAR: 60 KMPH, PORBANDAR: 63 KMPH AND AMRELI: 74
	KMPH.
GUJARAT & DIU	
	RAINFALL IN CM (REPORTED DURING 0830 HOURS IST OF
	17.05.2021 TO 0230 HOURS IST OF 18.05.2021): SURAT- 6.4,
	AMRELI – 7.6 AND BHAVNAGAR- 3.5.





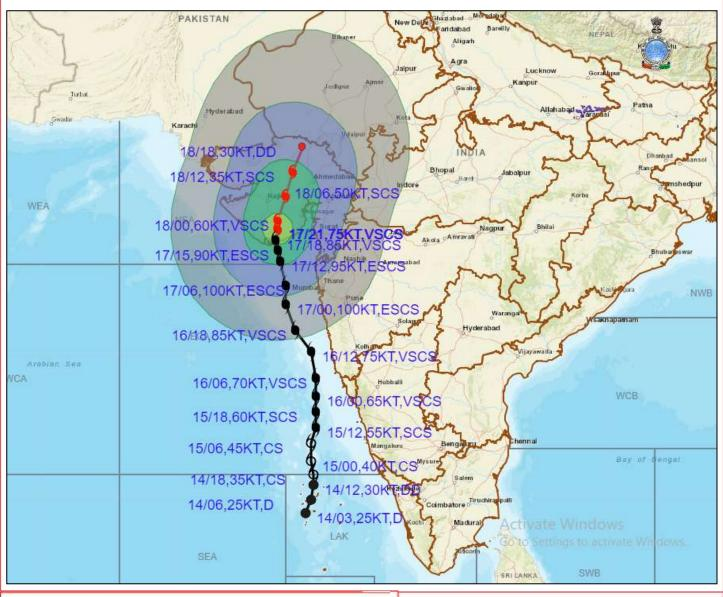
OBSERVED AND FORECAST TRACK ALONGWITH CONE OF UNCERTAINTY OF VERY SEVERE CYCLONIC STORM "TAUKTAE" OVER SAURASHTRA BASED ON 2100 UTC OF 17^{TH} MAY, 2021







OBSERVED AND FORECAST TRACK ALONGWITH CONE OF UNCERTAINTY OF VERY SEVERE CYCLONIC STORM "TAUKTAE" OVER SAURASHTRA BASED ON 2100 UTC OF 17TH MAY, 2021



IST=UTC + 0530 L: LOW PRESSURE AREA WML: WELL MARKED LOW PRESSURE AREA D: DEPRESSION (17-27 KT)

DD: DEEP DEPRESSION (28-33 KT) CS: CYCLONIC STORM (34-47 KT)

DATE/TIME IN UTC

SCS: SEVERE CYCLONIC STORM (48-63KT)
VSCS: VERY SEVERE CYCLONIC STORM (64-89 KT)

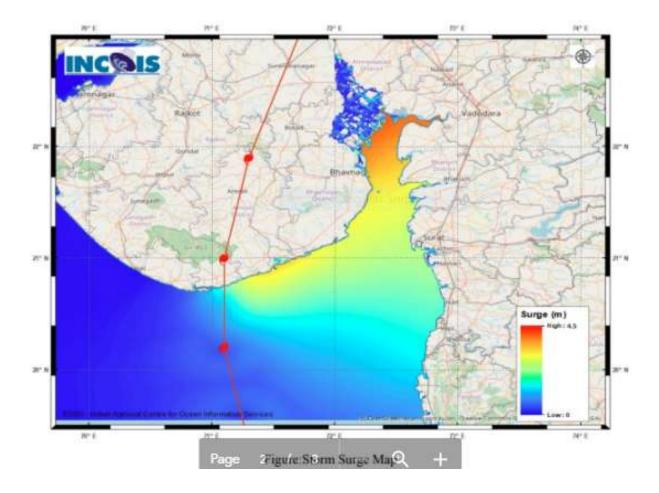
ESCS: EXTREMELY SEVERE CYCLONIC STORM (90-119 KT)

Sucs: SUPER CYCLONIC STORM (2 120 KT)

•	LESS THAN 34 KT
6	34-47 KT
6	≥ 48 KT
	OBSERVED TRACK
	FORECAST TRACK
	CONE OF UNCERTAINTY
AREA	OF MAXIMUM SUSTAINED WIND SPEED:
48	28-33 KT (52-61 KMPH)
	34-49 KT (62-91 KMPH)
	50-63 KT (92-117 KMPH)
1	⊇ ≥ 64 KT (≥118 KMPH)

IMPACT	OVER	THE	SEA

MSW (knot/kmph)	Impact	Action
28-33 (52-61)	Very rough seas	Total suspension of fishing operations
34-49 (62-91)	High to very high seas	Total suspension of fishing operations
50-63 (92-117)	Very high seas	Total suspension of fishing operations
≥ 64 (≥118)	Phenomenal	Total suspension of fishing operations



STORM SURGE GUIDANCE FROM INCOIS BASED ON 0530 HRS IST OBSERVATIONS

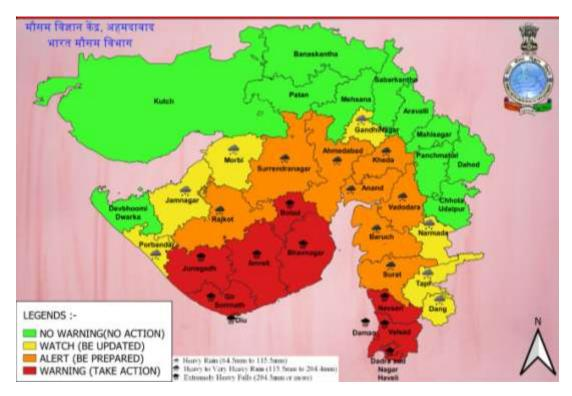
STORM SURGE HEIGHT INFORMATION:

Open with 🔻

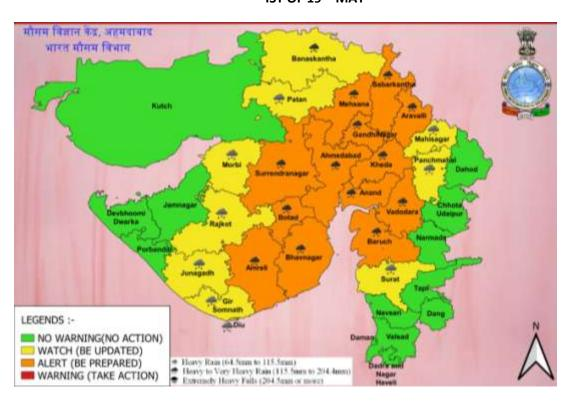
* The below listed surge beights are over and above as

MANDAL/TALUK	DISTRICT	STATE / UNION TERRITORY	NEAREST PLACE OF HABITATION	STORM SURGE (m) *	EXPECTED INUNDATION EXTENT (km)
Khambhat	Anand	Gujarat	Mitli	3.0-4.5	Upto 9.15
Bhavnagar	Bhavnagar	Gujarat	Narbad	3.0-4.2	Upto 2.90
Rajula	Amreli	Gujarat	Patva	2.1-3.8	Upto 1.08
Mundra	Bhavnagar	Gujarat	Vadgam	3.5-3.7	Upto 1.36
Jafarabad	Amreli	Gujarat	Rohisa	1.9-3.5	Upto 0.23
Vagra	Bharuch	Gujarat	Harinagar	1.8-3.4	Upto 0.88
Mahuva	Bhavnagar	Gujarat	Gadhada	1.6-3.3	Upto 0.31
Talaja	Bhavnagar	Gujarat	Talaja	1.6-3.2	Upto 0.39
Bharuch	Bharuch	Gujarat	Kasva	1.9-3	Upto 0.19
Hanset Mahal	Bharuch	Gujarat	Kantiyajal	1.7-3	Upto 4.41
Olpad	Surat.	Gujarat	Vansva	2.1-2.7	Upto 1.16
Una	Junagadh	Gujarat	Una	0.8-2.7	Upto 0.56
Hazira	Surat	Gujarat	Hajira Ina (ina)	1.8-2.6	Upto 1.33
Chorasi	Surat	Gujarat	Bhimpor	0.8-2.5	Upto 2.31
Navsari	Navsari	Gujarat	Borsi	1.5-2.4	Upto 0.64
Gandevi	Navsari	Gujarat	Mendhar	1.9-2.1	Upto 1.26
Valsad	Valsad	Gujarat	Malvan	1.6-2.1	Upto 0.51
Daman	Daman	Duman and Diu	Daman	1.4-1.8	Upto 0.12
Umargam	Valsad	Gujarat	Umargam	1.6-1.7	Upto 0.21
Dahanu	Palghar	Maharashtra	Narpad	0.7-1.5	Upto 1.05
Palghar	Palghar	Maharashtra	Akkarputti	0.5-1.2	Upto 0.75
Diu	Diu	Duman and Diu	Diu	0.9-1.1	Upto 0.32
Vasai	Palghar	Maharashtra	Jalsar	0.6-1.1	Upto 1.13
Wada	Thane	Maharashtra	Juchandra	1.1-1.1	Upto 0.21
Borsad	Anand	Gujarat	Tithor	1.4-1.5	Upto 0.52
Alibag	Raigarh	Maharashtra	Ranjankhar Davali	0.3-0.9	Upto 1.90
Bombay	Mumbai City	Maharashtra	Greater Bombay	0.7-0.9	Nil
Kodinar	Gir Somnath	Gujarnt	Chhara	0.4-0.8	Upto 0.32
Panvel	Raigarh	Maharashtra	Gavhan	0.7-0.8	Upto 0.72
Uran	Raigath	Maharashtra	Jasai	0.7-0.8	Upto 2.40
Murud	Raigarh	Maharashtra	Borti	0.5-0.7	Upto 0.21
Dapoli	Ratnagiri	Maharashtra	Tadachakond	0.4-0.5	Upto 0.11
Mandangarh	Ratnugiri	Maharashtra	Danda	0.4-0.5	Nil

HEAVY RAINFALL WARNING FOR GUJARAT STATE TILL 0830 HOURS IST OF 18TH MAY



HEAVY RAINFALL WARNING FOR GUJARAT STATE FROM 0830 HOURS IST OF 18^{TH} TO 0830 HOURS IST OF 19^{TH} MAY



WIND WARNING FOR GUJARAT STATE FROM 17^{TH} NIGHT TO 18^{TH} MAY NOON.

